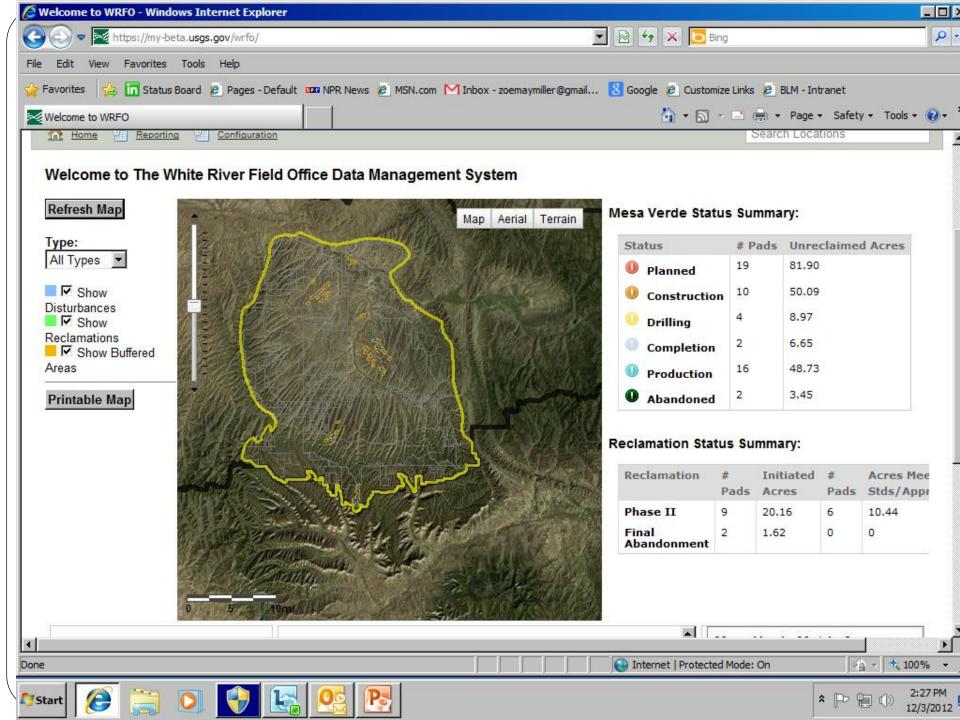
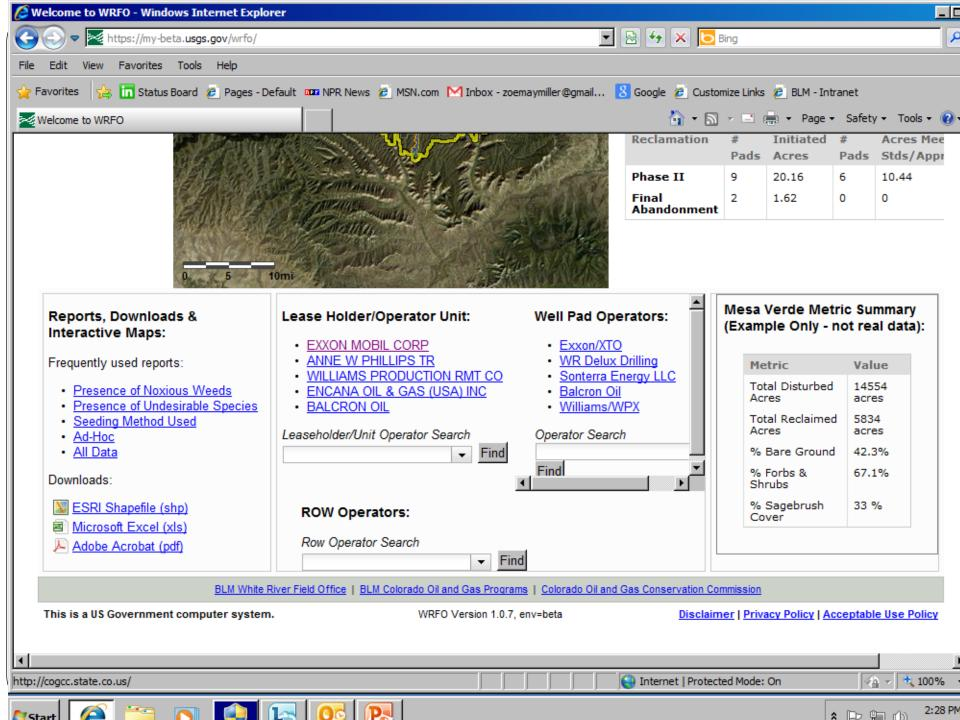
Reclamation Data Management System

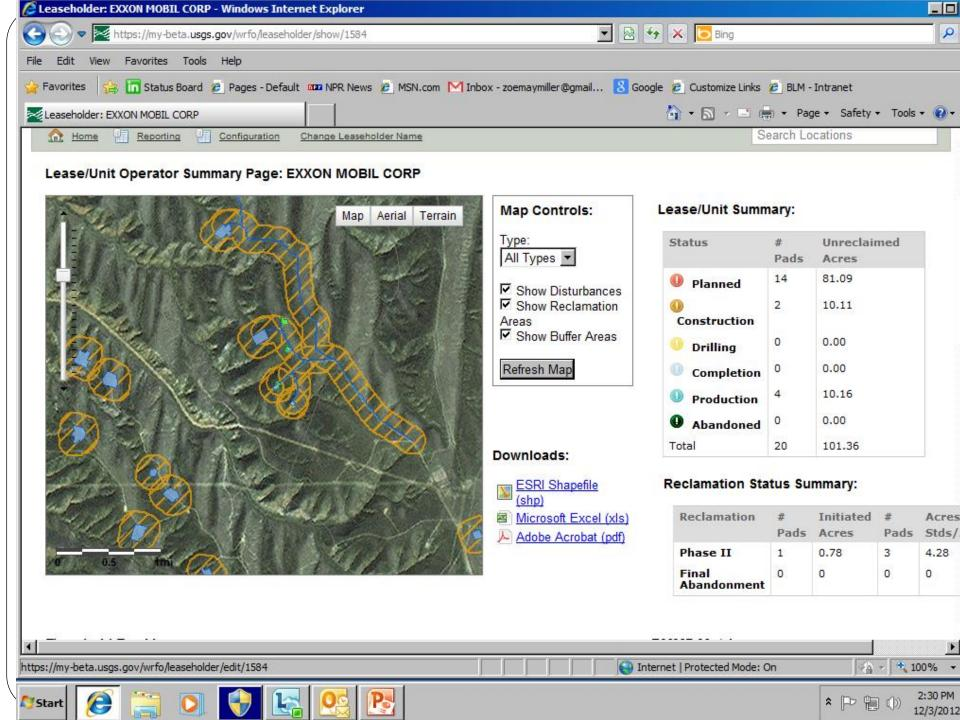
White River Field Office

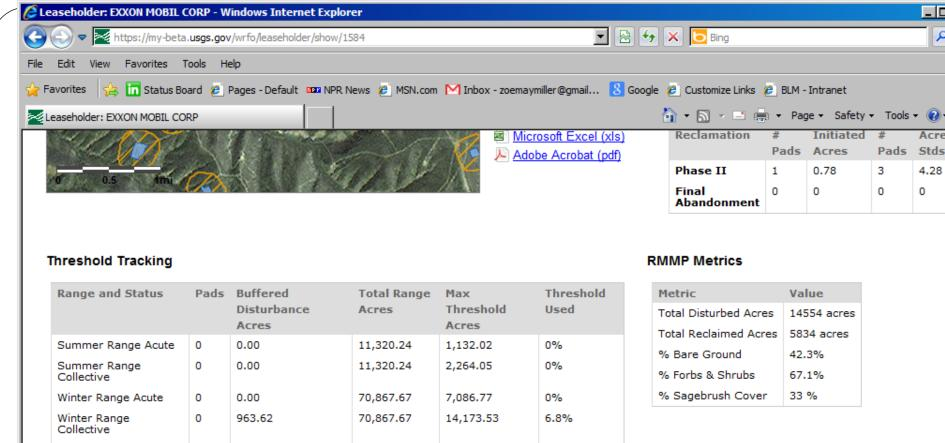
Data Management System (DMS)

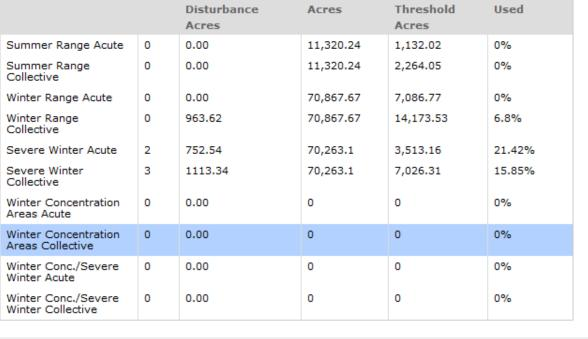
- Track and organize reclamation status data
 - O&G development requires intense recording keeping for BLM
 - electronic format would be considerably easier for BLM
 - Consistent format for all operators
 - System send notifications to BLM with status changes easier
 - Operators can plan locations
- Calculate and track Wildlife threshold concept































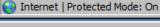










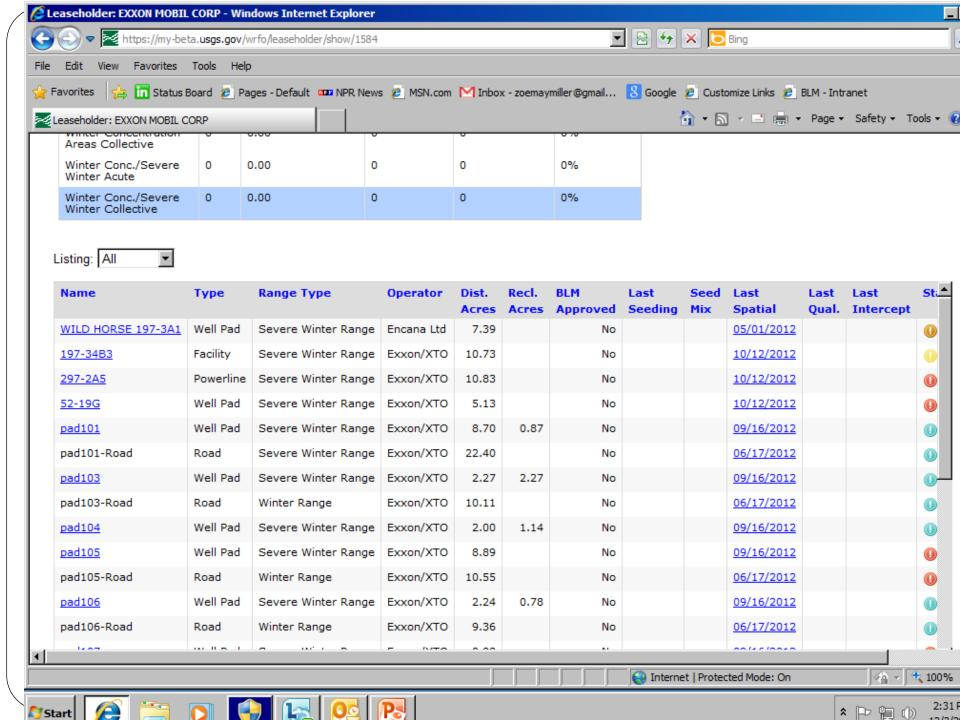


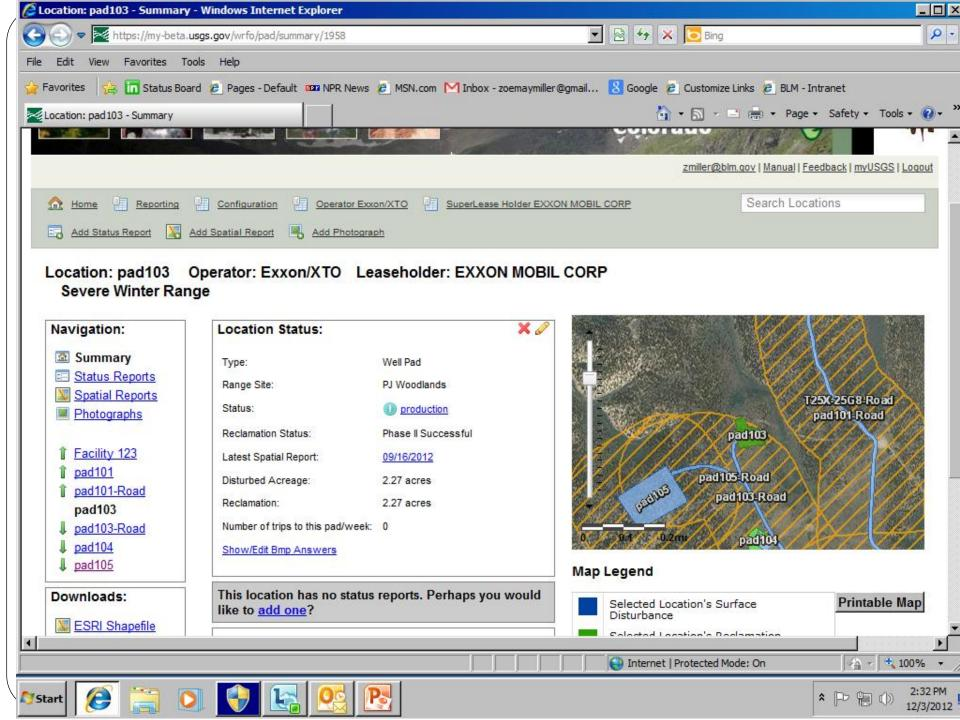


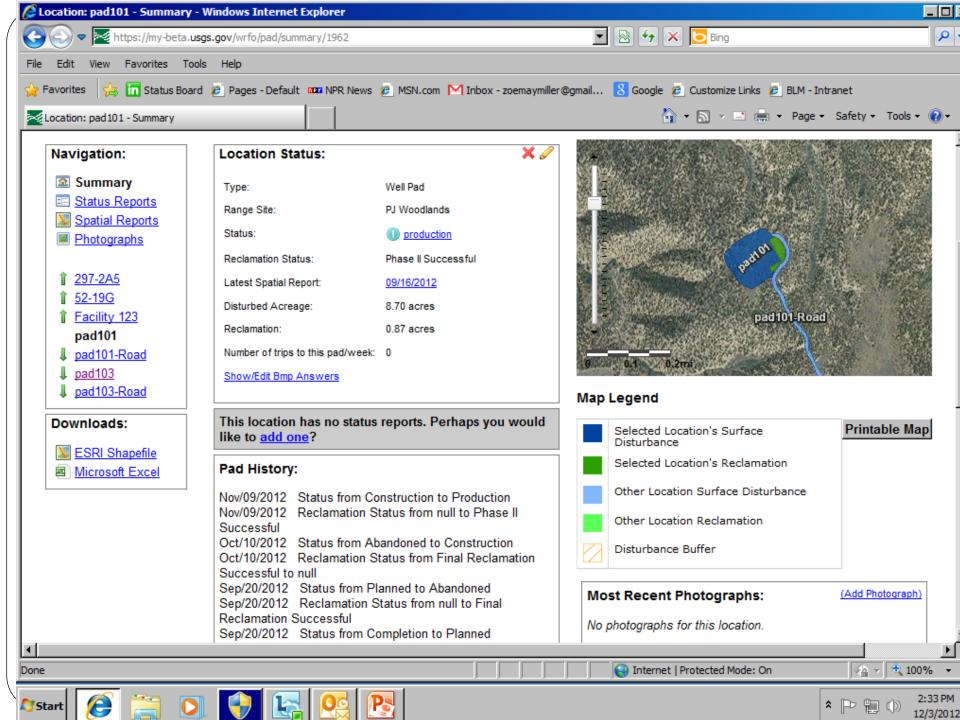


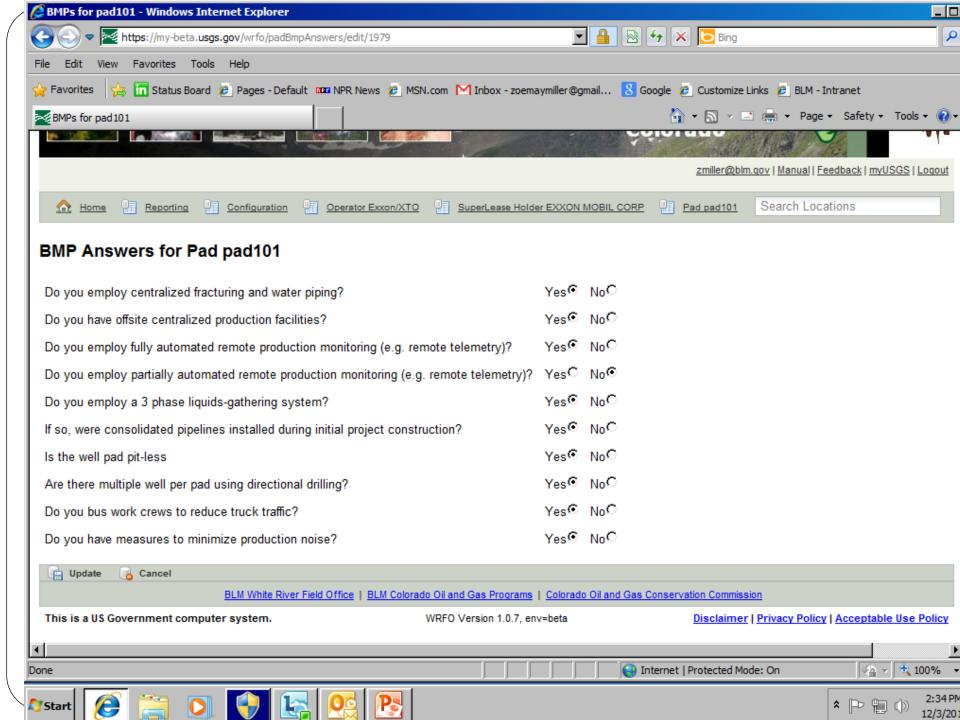
100%

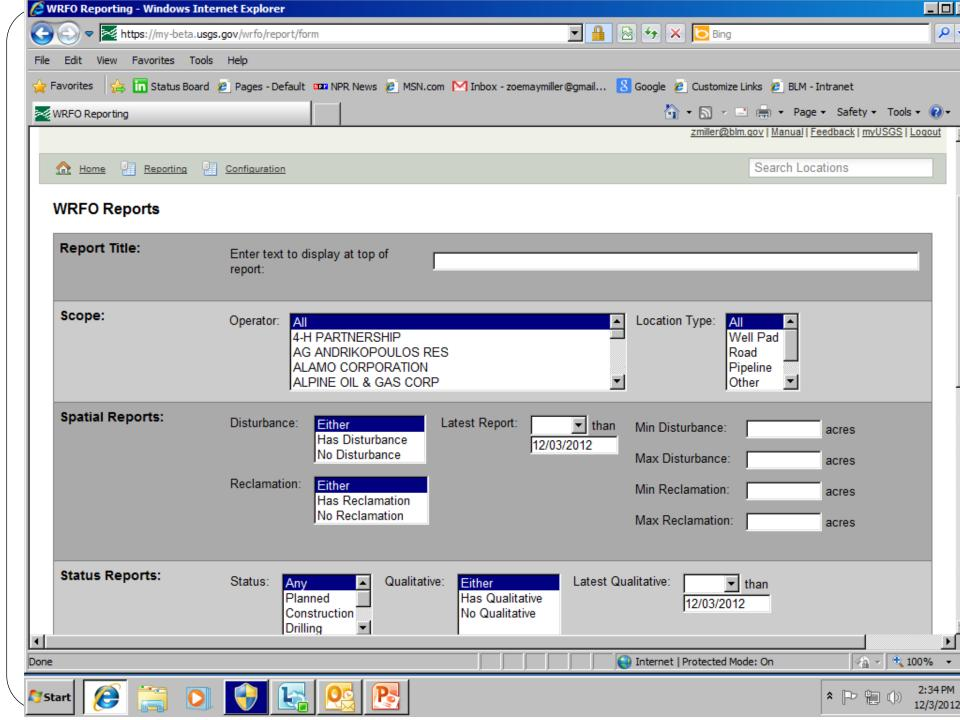


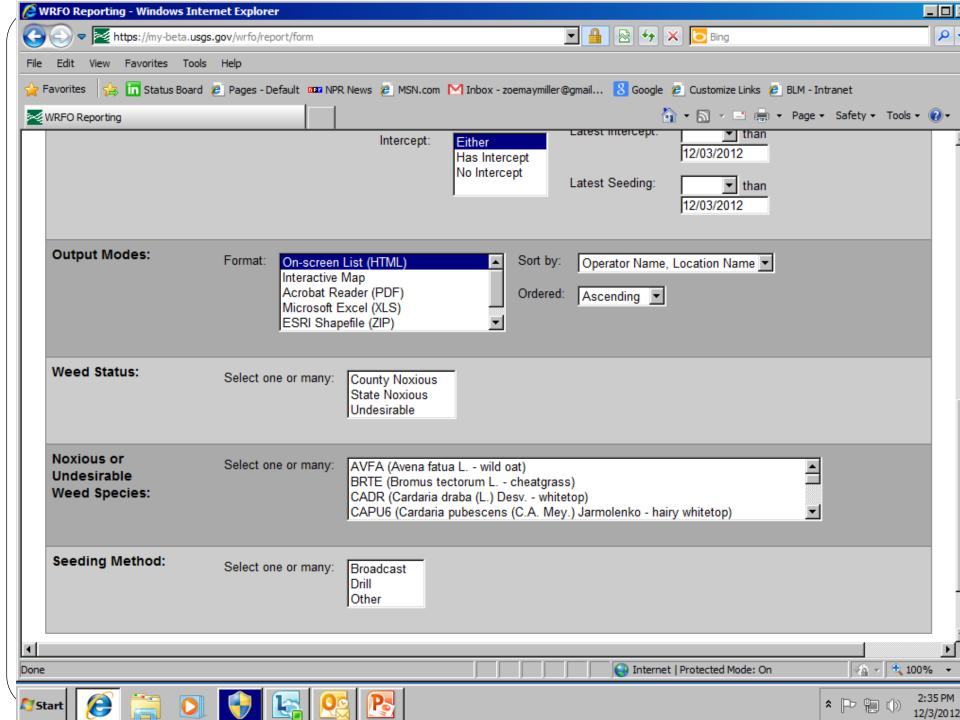


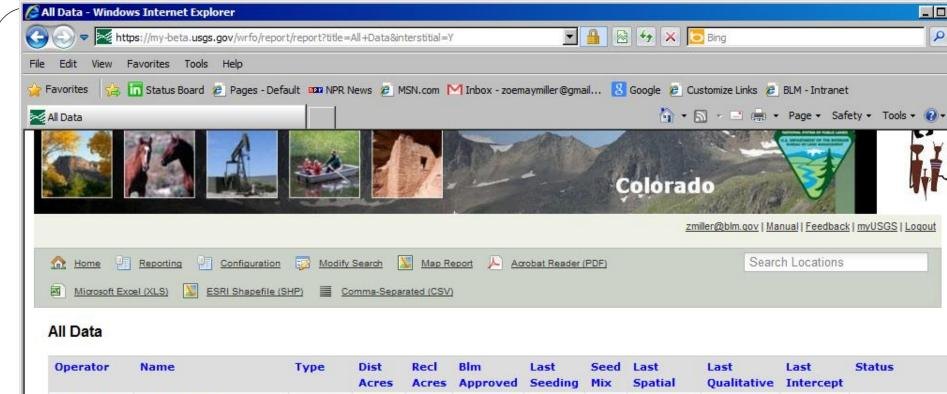












Operator	Name	Туре	Acres	Acres	Approved	Seeding	Mix	Spatial	Qualitative	Intercept	Status
Balcron Oil	FEDERAL 7-29	Well Pad			No						Onstruction
Balcron Oil	WRD FEDERAL 4-29	Well Pad	1.03	0.83	No			05/01/2012			Production
Balcron Oil	WRD FEDERAL 5-28	Well Pad	0.92	0.28	No			06/02/2012			0 Drilling
Balcron Oil	WRD FEDERAL 5-29	Well Pad	1.95	1.62	No			08/15/2012			Abandoned
Balcron Oil	WRD FEDERAL 6-29	Well Pad	1.89		No			08/15/2012			Production
DOMINION GAS VENTURES LP	TestPipeline1	Pipeline	76.97		No			08/01/2011			Construction
Encana Ltd	<u>SP 777</u>	Well Pad	5.66		No			08/12/2012			Onstruction
Encana Ltd	WILD HORSE 197-3A1	Well Pad	7.39		No			05/01/2012			Onstruction
Exxon/XTO	<u>197-34B3</u>	Facility	10.73		No			10/12/2012			0 Drilling
		<u> </u>						27 27			
	·							Takanak I Bask	and Made. On		(A) (A) 1000/















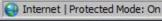












































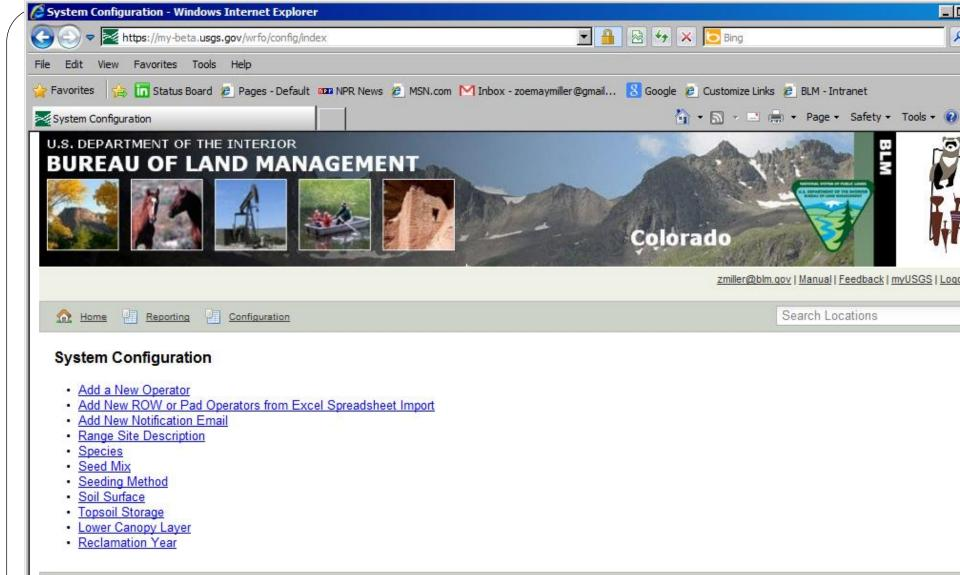












BLM White River Field Office | BLM Colorado Oil and Gas Programs | Colorado Oil and Gas Conservation Commission

This is a US Government computer system.

WRFO Version 1.0.7, env=beta

Disclaimer | Privacy Policy | Acceptable Use Poli

















